Y PWYLLGOR CYNLLUNIO

#### 14 RHAGFYR 2017

PLANNING COMMITTEE

14 DECEMBER 2017


RHANBARTH Y GORLLEWIN AREA WEST



#### CEISIADAU YR ARGYMHELLIR EU BOD YN CAEL EU CYMERADWYO

### APPLICATIONS RECOMMENDED FOR APPROVAL

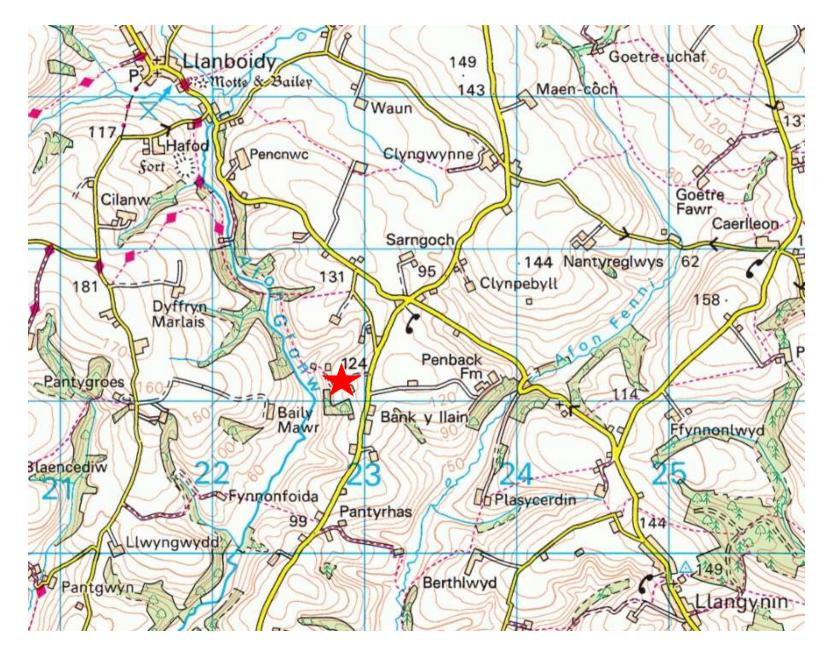




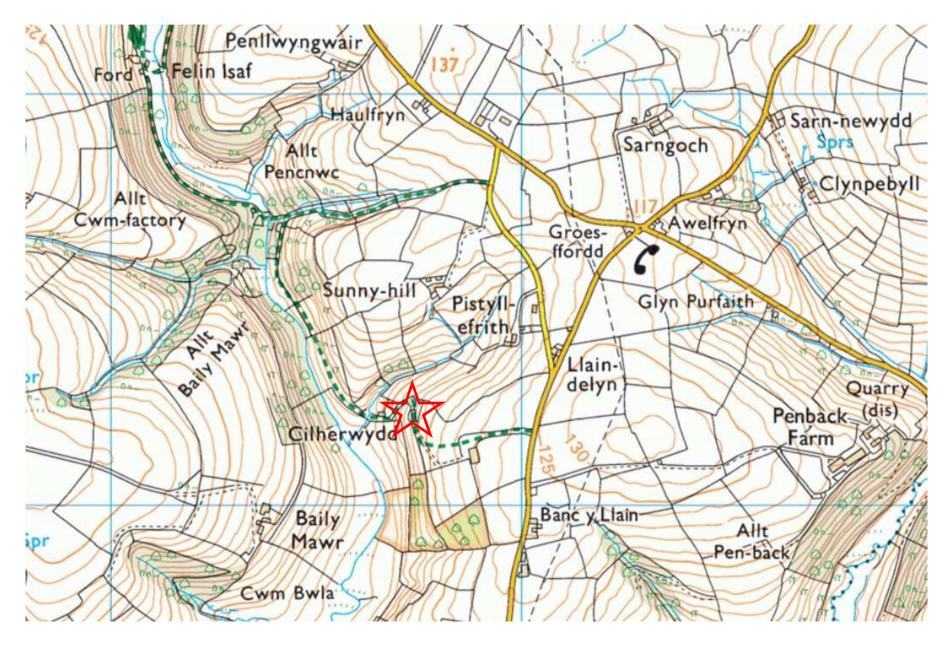
# W/33092



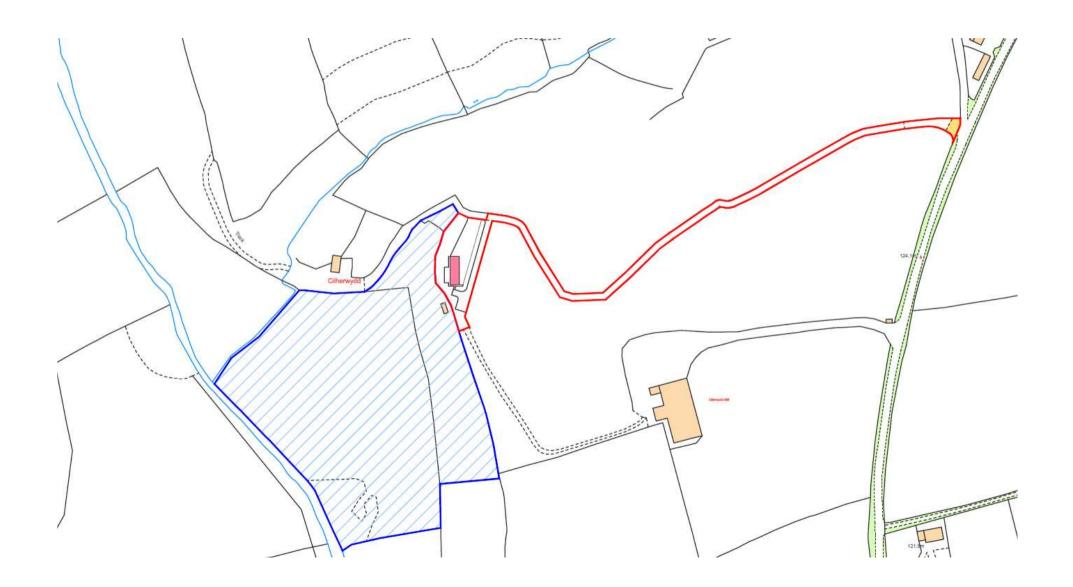
#### W/33092 Site Location




#### W/33092 Site Location



#### W/33092 Application site area



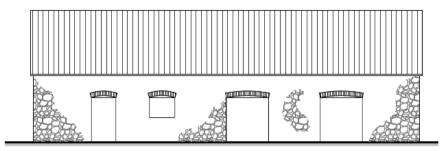
#### W/33092 Aerial Photo



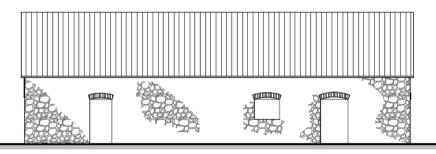
### W/33092 Right of Way



# W/33092 Existing Elevations and Floorplans

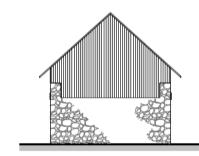


**West Elevation** 

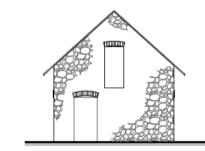


**East Elevation** 





**South Elevation** 



**North Elevation** 

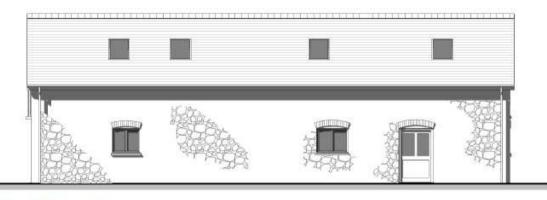
### W/33092 Proposed Site Plan



#### W/33092 Proposed Elevations



#### West Elevation



#### **East Elevation**

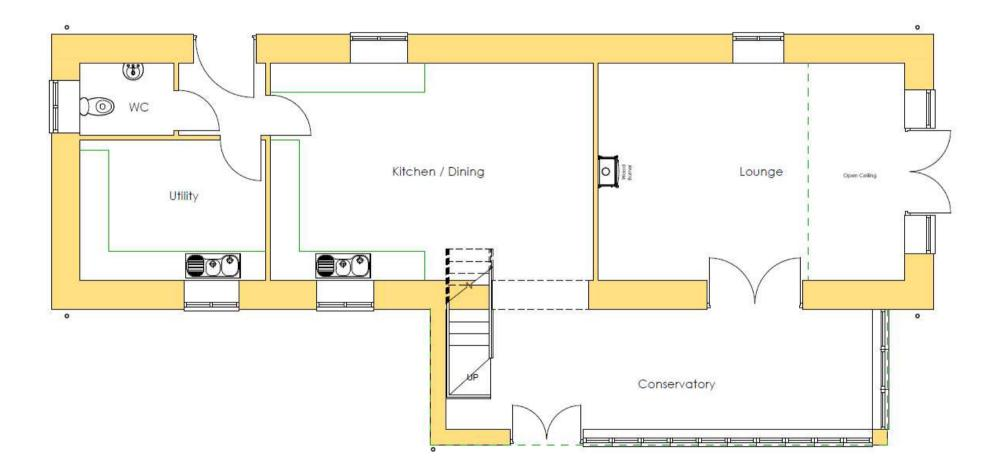


#### **South Elevation**

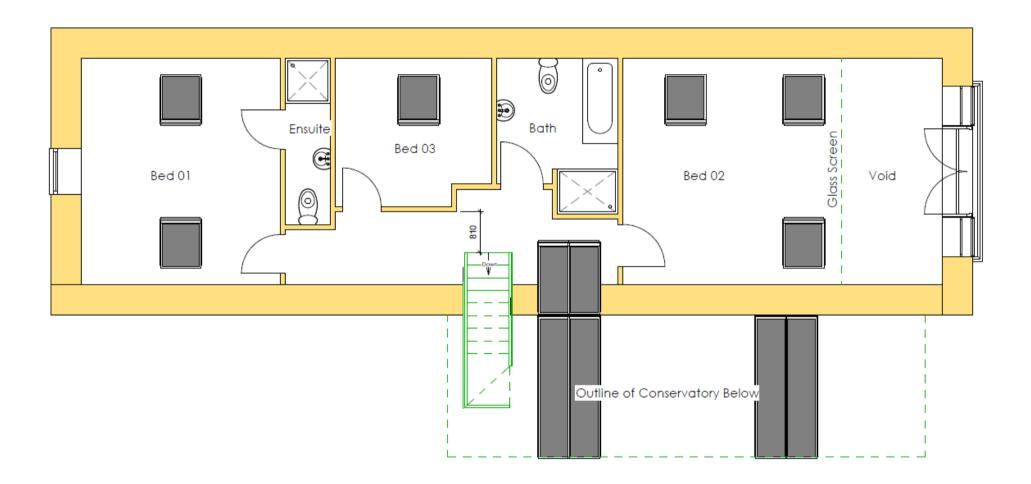


#### **North Elevation**

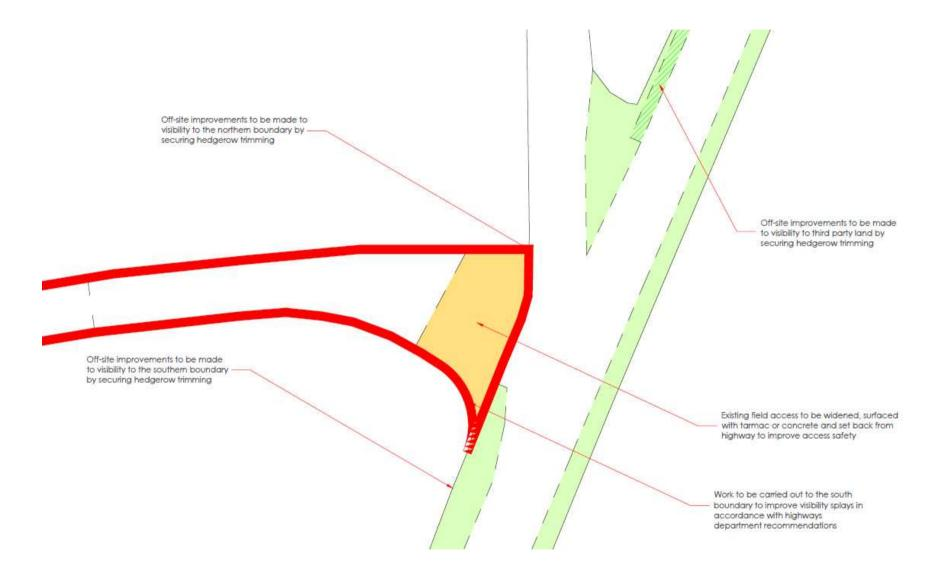
#### W/33092 Proposed Ground Floor Plans



#### W/33092 Proposed First Floor Plans



#### W/33092 Site Access Plan



#### W/33092 Side and Front Elevation



#### W/33092 Rear and Side Elevation



#### W/33092 Front Elevation & Extension



#### W/33092 Front Garden/Amenity Area



#### W/33092 Internal view




#### W/33092 Access drive



### CEISIADAU YR ARGYMHELLIR EU BOD YN CAEL EU GWRTHOD

### APPLICATIONS RECOMMENDED FOR REFUSAL

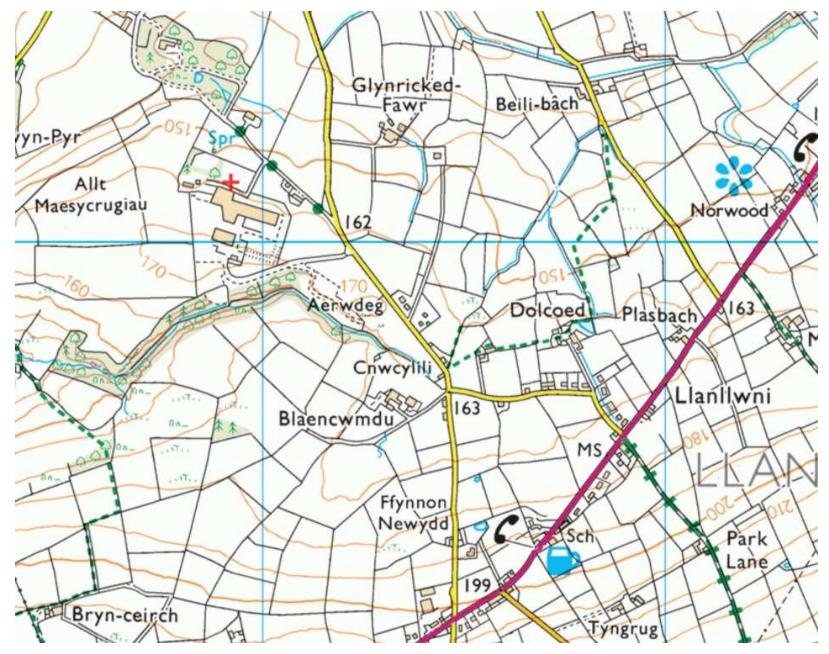




# W/35041



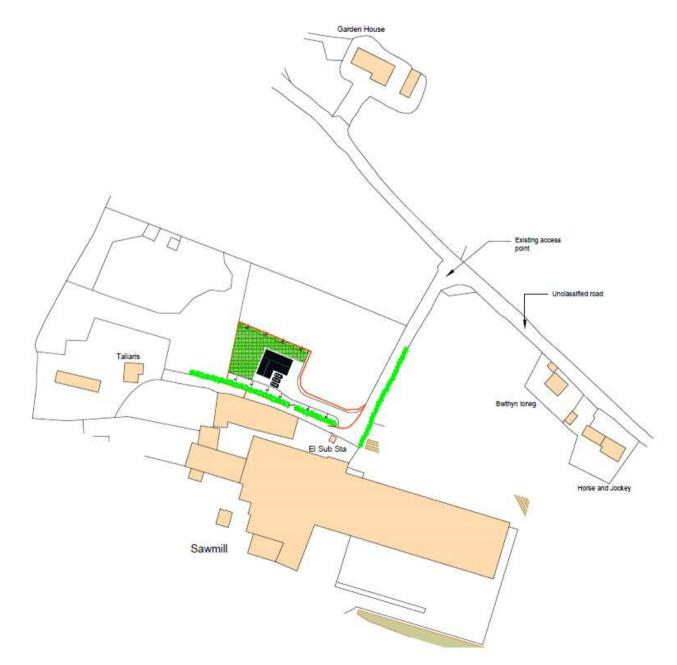
#### W/35041 Site Location



#### W/35041 Aerial Photo 2013/14



#### W/35041 Site Location Plan



#### W/35041 Indicative Layout Plan









